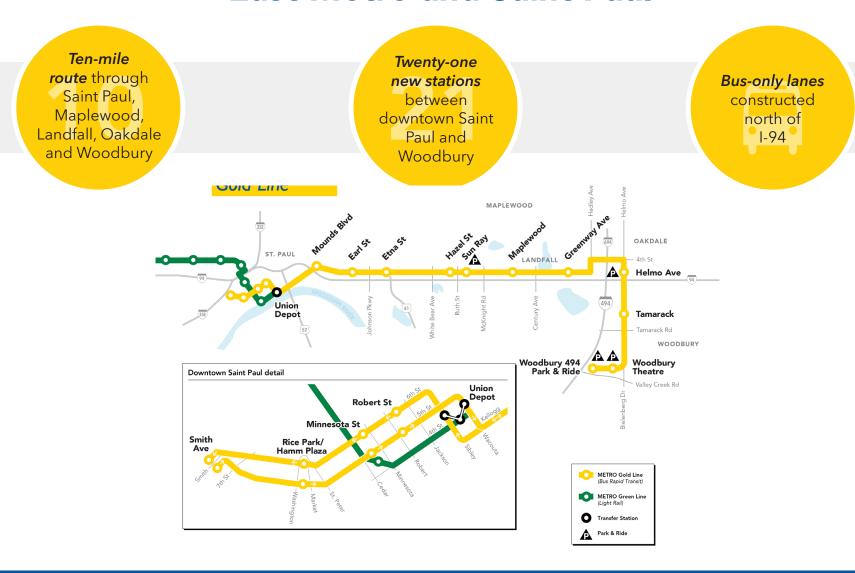


A new transit line that will connect the East Metro and Saint Paul





Minnesota's first Bus Rapid Transit (BRT) line that will operate primarily within exclusive bus-only lanes



Specialized buses



Frequent service:
All-day;
10-15 min service



Operates seven days a week



Limited stops



Pay before you board





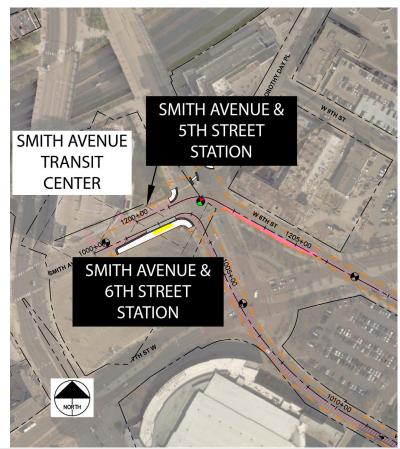




▲ BRT in bus-only lanes



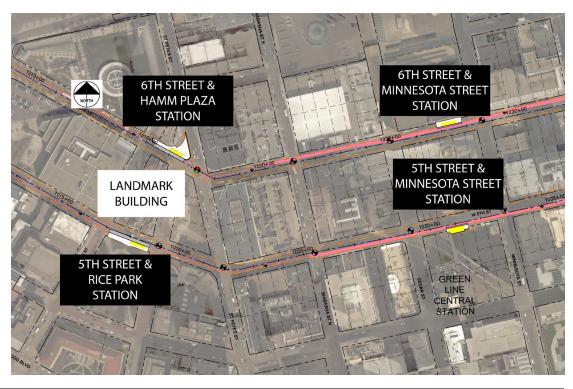
Smith Avenue & 5th Street/6th Street Stations



LEGEND								
BRT GUIDEWAY		BRIDGE/UNDERPASS		RETAINING WALL		CONSTRUCTION LIMITS		
BRT IN MIXED TRAFFIC		MEDIAN		EXISTING NOISE WALL TO REMAIN INPLACE		EXISTING RIGHT OF WAY		
STATION PLATFORM		PARK AND RIDE	•	EXISTING SIGNAL SYSTEM TO REMAIN INPLACE		EXISTING PROPERTY LINE		
SIDEWALK OR MULTI-USE TRAIL OR DRIVEWAY APRON		EXISTING GREEN LINE ROUTE	•	PROPOSED SIGNAL SYSTEM	₹	PROPOSED DIRECTIONAL LANE USE		
ROADWAY		PROPOSED NOISE WALL	•	MODIFY EXISTING SIGNAL SYSTEM				



5th Street & Rice Park/
6th Street & Hamm
Plaza Stations and
5th Street/6th Street &
Minnesota Street
Stations



	LEGEND							
BRT GUIDEWAY	BRIDGE/UNDERPASS	RETAINING WALL	— · — · — CONSTRUCTION LIMITS					
BRT IN MIXED TRAFFIC	MEDIAN	EXISTING NOISE WALL TO REMAIN INPLACE	—— — EXISTING RIGHT OF WAY					
STATION PLATFORM	PARK AND RIDE	EXISTING SIGNAL SYSTEM TO REMAIN INPLACE	— — — EXISTING PROPERTY LINE					
SIDEWALK OR MULTI-USE TRAIL OR DRIVEWAY APRON	EXISTING GREEN LINE ROUTE	PROPOSED SIGNAL SYSTEM	→ PROPOSED DIRECTIONAL LANE USE					
ROADWAY	PROPOSED NOISE WALL	MODIFY EXISTING SIGNAL SYSTEM						



5th Street/6th Street & Robert Street Stations and Union Depot Stations: 4th Street & Sibley Street/Wacouta Street



LEGEND								
BRT GUIDEWAY		BRIDGE/UNDERPASS		RETAINING WALL		CONSTRUCTION LIMITS		
BRT IN MIXED TRAFFIC		MEDIAN		EXISTING NOISE WALL TO REMAIN INPLACE		EXISTING RIGHT OF WAY		
STATION PLATFORM		PARK AND RIDE	•	EXISTING SIGNAL SYSTEM TO REMAIN INPLACE		EXISTING PROPERTY LINE		
SIDEWALK OR MULTI-USE TRAIL OR DRIVEWAY APRON		EXISTING GREEN LINE ROUTE	8	PROPOSED SIGNAL SYSTEM	*	PROPOSED DIRECTIONAL LANE USE		
ROADWAY		PROPOSED NOISE WALL	•	MODIFY EXISTING SIGNAL SYSTEM				



Mounds Boulevard Station



LEGEND							
BRT GUIDEWAY	BRIDGE/UNDERPASS	EXISTING NOISE WALL TO REMAIN INP	LACE — · — · CONSTRUCTION LIMITS				
BRT IN MIXED TRAFFIC	MEDIAN	— — PROPOSED NOISE WALL	— — — EXISTING PROPERTY LINE				
STATION PLATFORM	PARK AND RIDE	EXISTING SIGNAL SYSTEM TO REMAIN INPLACE	—— — EXISTING RIGHT OF WAY				
SIDEWALK OR MULTI-USE TRAIL OR DRIVEWAY APRON	STORMWATER TREATMENT LOCA	ATION PROPOSED SIGNAL SYSTEM	——				
ROADWAY	RETAINING WALL	MODIFY EXISTING SIGNAL SYSTEM	→ PROPOSED DIRECTIONAL LANE USE				



Earl Street Station



LEGEND							
BRT GUIDEWAY		BRIDGE/UNDERPASS		EXISTING NOISE WALL TO REMAIN INPLACE		CONSTRUCTION LIMITS	
BRT IN MIXED TRAFFIC		MEDIAN		PROPOSED NOISE WALL		EXISTING PROPERTY LINE	
STATION PLATFORM		PARK AND RIDE	•	EXISTING SIGNAL SYSTEM TO REMAIN INPLACE		EXISTING RIGHT OF WAY	
SIDEWALK OR MULTI-USE TRAIL OR DRIVEWAY APRON		STORMWATER TREATMENT LOCATION	8	PROPOSED SIGNAL SYSTEM	————	EXISTING WETLAND DELINEATION	
ROADWAY		RETAINING WALL	•	MODIFY EXISTING SIGNAL SYSTEM	*	PROPOSED DIRECTIONAL LANE USE	



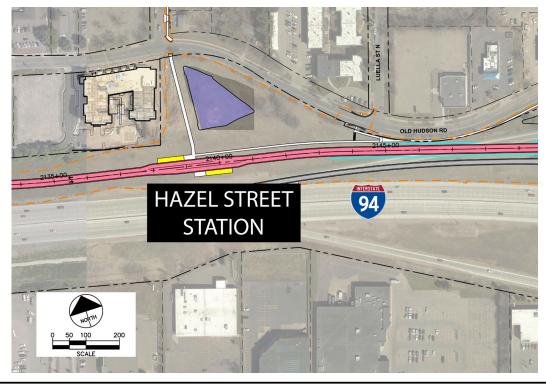
Etna
Street
Station



LEGEND								
BRT GUIDEWAY		BRIDGE/UNDERPASS		EXISTING NOISE WALL TO REMAIN INPLACE		CONSTRUCTION LIMITS		
BRT IN MIXED TRAFFIC		MEDIAN		PROPOSED NOISE WALL		EXISTING PROPERTY LINE		
STATION PLATFORM		PARK AND RIDE	•	EXISTING SIGNAL SYSTEM TO REMAIN INPLACE		EXISTING RIGHT OF WAY		
SIDEWALK OR MULTI-USE TRAIL OR DRIVEWAY APRON		STORMWATER TREATMENT LOCATION	⊗	PROPOSED SIGNAL SYSTEM	— -¥—	EXISTING WETLAND DELINEATION		
ROADWAY		RETAINING WALL	•	MODIFY EXISTING SIGNAL SYSTEM	*	PROPOSED DIRECTIONAL LANE USE		



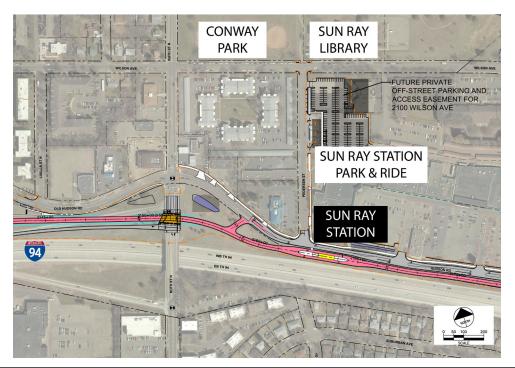
Hazel Street Station



LEGEND							
BRT GUIDEWAY		BRIDGE/UNDERPASS		EXISTING NOISE WALL TO REMAIN INPLACE		CONSTRUCTION LIMITS	
BRT IN MIXED TRAFFIC		MEDIAN		PROPOSED NOISE WALL		EXISTING PROPERTY LINE	
STATION PLATFORM		PARK AND RIDE	0	EXISTING SIGNAL SYSTEM TO REMAIN INPLACE		EXISTING RIGHT OF WAY	
SIDEWALK OR MULTI-USE TRAIL OR DRIVEWAY APRON		STORMWATER TREATMENT LOCATION	8	PROPOSED SIGNAL SYSTEM	<u></u> —————	EXISTING WETLAND DELINEATION	
ROADWAY		RETAINING WALL	•	MODIFY EXISTING SIGNAL SYSTEM	*	PROPOSED DIRECTIONAL LANE USE	



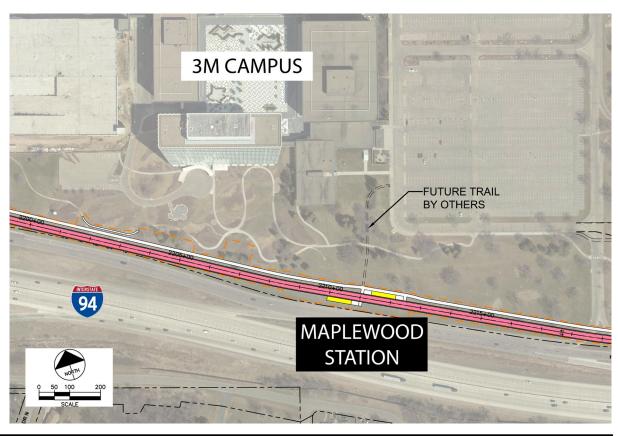
Sun Ray Station



LEGEND								
BRT GUIDEWAY	BRIDGE/UNDERPASS	EXISTING NOISE WALL TO REMAIN INPLACE	— · — · — CONSTRUCTION LIMITS					
BRT IN MIXED TRAFFIC	MEDIAN		— — — EXISTING PROPERTY LINE					
STATION PLATFORM	PARK AND RIDE	EXISTING SIGNAL SYSTEM TO REMAIN INPLACE	— — — EXISTING RIGHT OF WAY					
SIDEWALK OR MULTI-USE TRAIL OR DRIVEWAY APRON	STORMWATER TREATMENT LOCATION	PROPOSED SIGNAL SYSTEM	——业—— EXISTING WETLAND DELINEATION					
ROADWAY	RETAINING WALL	MODIFY EXISTING SIGNAL SYSTEM	→ PROPOSED DIRECTIONAL LANE USE					



Maplewood Station



LEGEND							
BRT GUIDEWAY		BRIDGE/UNDERPASS		EXISTING NOISE WALL TO REMAIN INPLACE		CONSTRUCTION LIMITS	
BRT IN MIXED TRAFFIC		MEDIAN		PROPOSED NOISE WALL		EXISTING PROPERTY LINE	
STATION PLATFORM		PARK AND RIDE	•	EXISTING SIGNAL SYSTEM TO REMAIN INPLACE		EXISTING RIGHT OF WAY	
SIDEWALK OR MULTI-USE TRAIL OR DRIVEWAY APRON		STORMWATER TREATMENT LOCATION	€	PROPOSED SIGNAL SYSTEM	<u></u> —————	EXISTING WETLAND DELINEATION	
ROADWAY		RETAINING WALL	•	MODIFY EXISTING SIGNAL SYSTEM	*	PROPOSED DIRECTIONAL LANE USE	



Greenway Avenue Station



LEGEND							
BRT GUIDEWAY		BRIDGE/UNDERPASS		EXISTING NOISE WALL TO REMAIN INPLACE		CONSTRUCTION LIMITS	
BRT IN MIXED TRAFFIC		MEDIAN		PROPOSED NOISE WALL		EXISTING PROPERTY LINE	
STATION PLATFORM		PARK AND RIDE	•	EXISTING SIGNAL SYSTEM TO REMAIN INPLACE		EXISTING RIGHT OF WAY	
SIDEWALK OR MULTI-USE TRAIL OR DRIVEWAY APRON		STORMWATER TREATMENT LOCATION	⊗	PROPOSED SIGNAL SYSTEM	<u></u> —————	EXISTING WETLAND DELINEATION	
ROADWAY		RETAINING WALL	•	MODIFY EXISTING SIGNAL SYSTEM	*	PROPOSED DIRECTIONAL LANE USE	



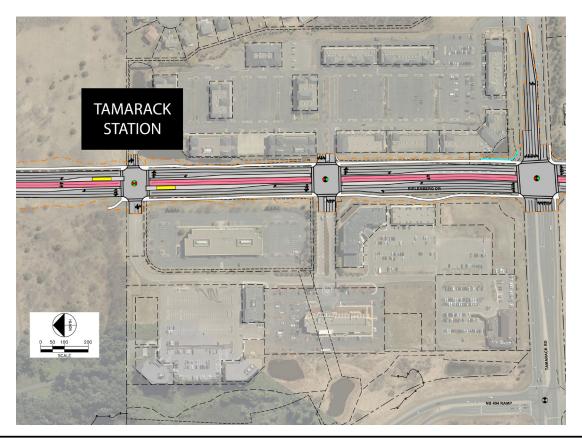
Helmo Avenue Station



LEGEND							
BRT GUIDEWAY	BRIDGE/UNDERPASS		EXISTING NOISE WALL TO REMAIN INPLACE	— · — · — CONSTRUCTION LIMITS			
BRT IN MIXED TRAFFIC	MEDIAN		PROPOSED NOISE WALL	— — — EXISTING PROPERTY LINE			
STATION PLATFORM	PARK AND RIDE	•	EXISTING SIGNAL SYSTEM TO REMAIN INPLACE	—— — EXISTING RIGHT OF WAY			
SIDEWALK OR MULTI-USE TRAIL OR DRIVEWAY APRON	STORMWATER TREATMENT LOCATION	8	PROPOSED SIGNAL SYSTEM	——			
ROADWAY	RETAINING WALL	•	MODIFY EXISTING SIGNAL SYSTEM	▼ PROPOSED DIRECTIONAL LANE USE			



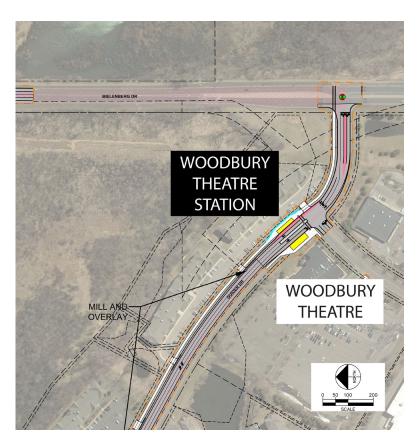
Tamarack Station



LEGEND							
BRT GUIDEWAY		BRIDGE/UNDERPASS		EXISTING NOISE WALL TO REMAIN INPLACE		CONSTRUCTION LIMITS	
BRT IN MIXED TRAFFIC		MEDIAN		PROPOSED NOISE WALL		EXISTING PROPERTY LINE	
STATION PLATFORM		PARK AND RIDE	8	EXISTING SIGNAL SYSTEM TO REMAIN INPLACE		EXISTING RIGHT OF WAY	
SIDEWALK OR MULTI-USE TRAIL OR DRIVEWAY APRON		STORMWATER TREATMENT LOCATION	8	PROPOSED SIGNAL SYSTEM	<u></u> ————	EXISTING WETLAND DELINEATION	
ROADWAY		RETAINING WALL	•	MODIFY EXISTING SIGNAL SYSTEM	*	PROPOSED DIRECTIONAL LANE USE	



Woodbury Theatre Station



LEGEND					
BRT GUIDEWAY	BRIDGE/UNDERPASS	EXISTING NOISE WALL TO REMAIN INPLACE	— · — · — CONSTRUCTION LIMITS		
BRT IN MIXED TRAFFIC	MEDIAN	PROPOSED NOISE WALL	— — — EXISTING PROPERTY LINE		
STATION PLATFORM	PARK AND RIDE	EXISTING SIGNAL SYSTEM TO REMAIN INPLACE	—— — EXISTING RIGHT OF WAY		
SIDEWALK OR MULTI-USE TRAIL OR DRIVEWAY APRON	STORMWATER TREATMENT LOCATION	PROPOSED SIGNAL SYSTEM	──¥── EXISTING WETLAND DELINEATION		
ROADWAY	RETAINING WALL	MODIFY EXISTING SIGNAL SYSTEM	▼ PROPOSED DIRECTIONAL LANE USE		



Woodbury 494 Park & Ride Station



LEGEND					
BRT GUIDEWAY	BRIDGE/UNDERPASS		EXISTING NOISE WALL TO REMAIN INPLACE	— · — · — CONSTRUCTION LIMITS	
BRT IN MIXED TRAFFIC	MEDIAN		PROPOSED NOISE WALL	— — — EXISTING PROPERTY LINE	
STATION PLATFORM	PARK AND RIDE	8	EXISTING SIGNAL SYSTEM TO REMAIN INPLACE	—— — EXISTING RIGHT OF WAY	
SIDEWALK OR MULTI-USE TRAIL OR DRIVEWAY APRON	STORMWATER TREATMENT LOCATION	8	PROPOSED SIGNAL SYSTEM	——	
ROADWAY	RETAINING WALL	•	MODIFY EXISTING SIGNAL SYSTEM	→ PROPOSED DIRECTIONAL LANE USE	

METRO Gold Line BRT Updates



Website

K

www.metrotransit.org/gold-line

Phone



651-602-1955

Email



goldline@metrotransit.org

Social Media



Twitter: @GoldLineBRT

f

Facebook: @MetroTransitMN

Community Outreach Coordinator



Liz Jones

elizabeth.jones@metrotransit.org 651-602-1977



▲ BRT in bus-only lanes

▼ Example of a station

